

11. Waipapa Papanui-Innes-Central Community Board Area Report - July 2023

Reference / Te Tohutoro:	23/905895
Report of / Te Pou	Emma Pavey, Community Governance Manager Papanui-Innes-
Matua:	Central (Emma.Pavey@ccc.govt.nz)
General Manager /	Mary Richardson, General Manager Citizens & Community
Pouwhakarae:	(Mary.Richardson@ccc.govt.nz)

1. Purpose of Report Te Pūtake Pūrongo

This report provides the Board with an overview on initiatives and issues current within the Community Board area.

2. Officer Recommendations Ngā Tūtohu

That the Waipapa Papanui-Innes-Central Community Board:

1. Receive the Waipapa Papanui-Innes-Central Community Board Area Report for July 2023.

3. Community Support, Governance and Partnership Activity

3.1 **Community Governance Projects**

Activity	Detail	Timeline	Strategic Alignment
Board Plan - Shirley Community Reserve	Engagement with the community to determine a vision for the future of Shirley Community Reserve. Refer detail of recent engagement activity further below in this report.	Ongoing	Te Haumako Te Whitingia Strengthening Communities Together Strategy
Board Plan - Implementation of Safety Initiatives	Includes advocacy for short and medium-term solutions to address youth safety issues at Northlands Shopping Centre and the surrounding area. Collaborative work being explored for youth workers in the Papanui ward to make connections, be present after school at the mall, and potentially to develop a youth health and wellbeing space.	Ongoing	Te Haumako Te Whitingia Strengthening Communities Together Strategy
Board Plan - Downstream Effects Management Plan (DEMP)	Since the opening of the Christchurch Northern Corridor (CNC), the Council has monitored the impact of the works as part of the DEMP Stage 2. The <u>St Albans, Edgeware and Mairehau</u> <u>transport projects site</u> details traffic improvements made in these areas	Ongoing	Liveable city



	aimed at managing the traffic from the CNC and improving pedestrian and cycle connections.		
2023-24 Strengthening Communities Funding	The Strengthening Communities Fund supports community-focused organisations whose projects contribute to the strengthening of community wellbeing. The Board's Discretionary Response Fund, from which the Board funds its own projects, as well as those of community organisations will also be refreshed in the funding round.	The Board will consider funding recommendations at its August meeting.	Te Haumako Te Whitingia Strengthening Communities Together Strategy
Edible and Sustainable Garden Awards 2023	A partnership between the Waipapa Papanui-Innes-Central Community Board and the <u>Canterbury Horticultural</u> <u>Society</u> provides an opportunity to celebrate all types of food gardens.	Certificates have been presented by Board members to recipient in the community (selected photos below).	Te Haumako Te Whitingia Strengthening Communities Together Strategy Resilient Communities





3.2 **Community Funding Summary**

The Board's funding pools for 2023-24 will be confirmed at its August meeting. Further grants made from the Board 2022-23 Youth Development Fund under delegation are noted here:

2022-23 Waipapa Papanui-Innes-Central Youth Development Fund (YDF)	
Approved under delegation since last report:	
Grant to Amelia Black, Cherry Zhang, Georgia Barrett-Dobson and Jason (Yulin) Zhang (detailed in Attachment A)	\$320
Grant for Olive Williams (detailed in Attachment B)	\$100
BALANCE (at time of writing):	\$505



3.3 Upcoming Community Events and Activities

AVEBURY HOUSE

• FRESH Events 2023

Information on events from Youth & Cultural Development (YCD) is available at <u>this link</u>.



• Volunteer Events

HANGI 🔆 LIGHT DISPLAY

WORKSHOPS 💥 ENTERTAINMENT

AND MORE!

Saturday, 15 July

2:30pm to 6:30pm

Richmond Community Garden

Visit <u>this link</u> for the variety of volunteer events held around the city. Activities vary, but may involve general clean ups, planting, weeding and mulching. Some planting events are family-friendly and <u>eligible for Children's University (CU) credits</u>.

Also visit <u>this link</u> to volunteer at a Council-produced event.

• Other upcoming community events and festivals in the city

Visit <u>this link</u> for the variety of community events and festivals held around the city. This also links to the <u>What's On</u> site, where can found one-off and regular events like:

• <u>Matariki celebrations</u> at Te Matatiki Toi Ora The Arts Centre (3 to 20 Hōngongoi July 2023).

• **Matariki in the Zone** – 15 July (2.30-6.30pm) at Richmond Community Garden.

• <u>Tīrama Mai powered by Orion and Connetics</u> - the ultimate light festival experience based on Matariki in Ōtautahi Christchurch. A stunning display of light and sound that celebrates the Māori New Year and the coming of winter. This annual festival of light is this year held 7-15 July, 5-



10pm, located in Victoria Square.

Live readings of Matariki stories and Māori legends will be performed around the Ngā Kōrero Pakiwaitara (Matariki story telling fire pit), located in Victoria Square on 7, 8, 9, 14 and 15 July from 6-8pm (at other date and times, recordings of the stories will be played).

- **Kapa Haka Showcase** part the Matariki celebrations at Te Matatiki Toi Ora The Arts Centre, the details for this event are at <u>this link</u>.
- **Photography Book Club** held monthly in Phillipstown, with details at <u>this link</u>, an opportunity for photographers and enthusiasts to come together and share their favourite books, learn from each other and connect over their shared passion. Led every month by a different local artist at Photosynthesis.



• Christchurch City Council Libraries Events

Christchurch City Libraries run a wide range of classes and programmes both in libraries and through its learning centres for everyone from babies to seniors, with information at this link.

The Libraries' Events Calendar can be found <u>here</u>, and there are dedicated pages for significant events like <u>KidsFest</u>, <u>Wikin te Taetae ni Kiribati - Kiribati Language Week</u> (9-15 July), and <u>Cook Islands Language Week</u> (30 July – 5 August).

3.4 **Participation in and Contribution to Decision Making**

3.4.1 Report back on other Activities contributing to Community Board Plan

• Papanui Bush Planting Day

A rather muddy Papanui Bush Planting Day on 10 June witnessed not just the ceremony of Mayor Phil Mauger and MP Duncan Webb planting a Rimu to commemorate the coronation of King Charles III, but significantly an amazing all-



round community effort powered by the Papanui Rotary Club and the support of the Council's Parks Team, to see around 1,000 natives planted along the new pathway.







Murchison Park Tree Planting and Future Planning



Another significant planting day for the area was the Styx Living Laboratory Trust's planting event at Murchison Park on 18 June to expand the native planting area alongside the swale as a first step in what is a longer term vision the Trust has for the Park.



• Liaison Meeting with Ward School Principals

The Board held a liaison meeting with School Principals in the Board area on 23 June 2023 where in addition to hearing from the Principals in relation to issues relevant to their schools, the Council's Community Travel Advisor gave a presentation on Safe and Sustainable School Travel, outlining the offerings of the Council is this space.



The Principals commended staff's work in this space, noting the support available from the Council team in this area. Following the meeting the Community Travel

Advisor relayed to the Principals that the Council has: a safe and sustainable school travel programme that looks to provide ongoing engagement with you around road safety and active travel to your school. You can find out more information and sign up here https://ccc.govt.nz/transport/gettingaround/schooltravel/school-travel-programme

Here is also the page to our general school travel information and where you can sign up to our termly newsletter to be kept in the loop with everything that is happening. <u>https://ccc.govt.nz/transport/getting-</u> <u>around/schooltravel/</u>



Shirley Community Reserve Engagement - Shirley Schools





On the afternoon of Friday, 23 June 2023 Community Governance, Project and Engagement staff descended on Shirley Primary School to engage with the children on the vision for the space right across the road from them at Shirley Community Reserve, and found a highly engaged audience with an amazing appetite for providing input and devouring the small mountain of sausages staff sizzled up at double speed for the hunger bellies and minds of young neighbours of the reserve.

Staff did it all again the following week on Thursday, 29 June 2023 at Shirley Intermediate School before rushing back to brief the Board.







• Dusk to Dawn

In partnership with Papanui Youth Development Trust, the Waipapa and Waimaero Community Boards hosted the sixth Dusk to Dawn, which took place from 8pm Friday 30 June to 8am Saturday 1 July 2023.

150 eager teens gathered to participate in the night's activities supported by Youth Leaders and Council staff members. Young people had an action-packed night fill



with local activities and fun, including silent discos, swimming, and quizzes.

Ngā mihi to all of our leaders and volunteers for holding it together over a marathon of a night and still coming up with a smile in the morning. Special thanks go to the Council's

outstanding recreation staff for opening up and crewing the Graham Condon Sport and Recreation Centre.







• FRESH event - Shirley Community Reserve

The FRESH 3-on-3 Basketball Tournament held at Shirley Community Reserve on Thursday 6 July 2023 attracted a good number of attendees into the brisk weather, complemented by the attraction of free fades and braids, and a sausage sizzle, in addition to the tournament, and accompanied by Council engagement on the future of the Reserve.

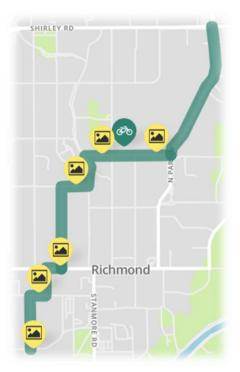






3.4.2 Council Engagement and Consultation

• Way Safer Streets (consultation closes 16 July 2023)



The Council has received Government funding for a range of improvements that make it safer to walk, cycle and bus, which helps reduce congestion, lowers emissions and makes it easier for everyone to get around.



Most of the proposed projects are in Linwood and Bromley, areas currently lacking in real travel choice. Though there are also proposed cycleway connection projects in Richmond, Barrington, Halswell, Aidanfield, Cashmere, to help people get around.

The Have Your Say page can be found at <u>this link</u>. The <u>interactive</u> <u>map</u> provides further detail through clicking on the travel pins, where submission comments on the projects can also be entered.

• Draft Greater Christchurch Spatial Plan (consultation closes 23 July 2023)

The Council is part of the Whakawhanake Kāinga Komiti (Urban Growth Partnership for Greater Christchurch). The Komiti has released a draft Greater Christchurch Spatial Plan for public consultation. The Have Your Say page is at <u>this link</u>.



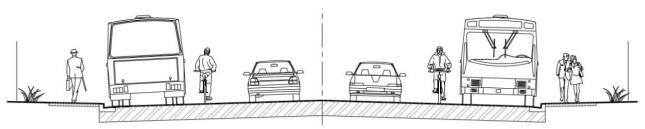
• South-East Central Neighbourhood Plan (feedback closes 24 July 2023)

The South-East Central Neighbourhood Plan is part of the Central City Residential Programme Project 8011 which was endorsed by the Council in 2018. The Council is inviting people to provide feedback on what they enjoy about the area, aspects that could be improved, and to share any local knowledge that should be considered. Feedback can be shared at <u>this link</u>, and further information on the development of a neighbourhood plan can be found <u>here</u>.



• Innes Road Renewal (consultation closes 12 July 2023)

The Council is planning to renew Innes Road as its condition has deteriorated and needs to be fixed. Other improvements are also planned to make it safer to travel on Innes Road. The detail and portal for making a submission are at the Have Your Say page at <u>this link</u>.



• Cruising and Prohibited Times on Roads Bylaw (consultation closes 25 July 2023)

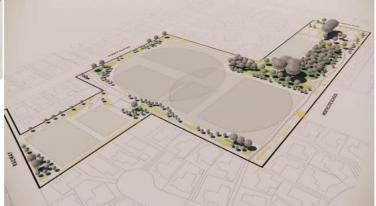
The Council is reviewing its Cruising and Prohibited Times on Roads Bylaw. It aims to reduce dangerous and antisocial behaviour on our city's roads. The Have Your Say page at <u>this link</u> outlines the detail, how to make a submission, and how the decision will be made.

• Tree Planting Plans (consultation closes 25 July 2023)



Earlier this year the Council adopted the Urban Forest Plan for Ōtautahi Christchurch. Putting that Plan into action, to make the most of some government funding, and the remaining time left in the 2023 planting season (which runs from April – September), tree planting plans are being fast-tracked for 14 parks and reserves across Christchurch and Banks Peninsula.

Further information and the portal for providing feedback about the tree planting plans is at the Have Your Say page at <u>this link</u>.



What Matters Most (early feedback closes 13 August 2023)

Early engagement for the Long Term Plan is being helped with this new online tool: <u>www.ccc.govt.nz/whatmattersmost</u>. The key activity of the campaign is a participatory budgeting exercise where people have 100 points they can attribute to 17 core services. They are invited to put those points on as many or as few services as they like – there is no right or wrong answer. The invitation is to help sort the must-haves from the nice-to-haves, for the development of the Council's next Long Term Plan.





3.5 Governance Advice

3.5.1 St Albans Park drainage and pathway works

The Parks Team updated the Board last month of the completion of the St Albans drainage and pathways works as shown below:



3.5.2 Slow Speed Neighbourhood Signage – East Papanui

The Transport Team provided the below advice in relation concerns about speed signage and compliance in East Papanui slow speed neighbourhood expressed by residents:

When Council changes speed limits on our streets, we monitor the average operating speeds and investigate options for further measures, including enforcement, where required if compliance isn't being achieved. We would normally leave the scheme for around 6 months for the scheme to settle in and people become familiar with the changes.

Currently it is only proposed to sign the entry into lower speed zones. Speed limit signage is required where a new speed limit takes effect, however repeater signs are generally used where the speed limit is above 50km/h and below 100km/h. They are not usually necessary if the nature of a particular length of road is such that a road user would reasonably understand that the speed limit displayed on the last speed limit sign remains the speed limit on the road throughout the whole of that length of road. Unless a driver passes a sign with a higher speed limit, a driver should continue at the speed of the last sign observed. Gating repeater signs along residential streets can lead to signage clutter.



Speed data from the national database (NZTA MegaMaps GIS information provided by TomTom) shows that the current average operating speeds on the different streets are as follows:

- Grassmere Street 34km/h
- Grants Road (bend to Gambia St) 34 km/h
- Grants Road (Gambia to Papanui) 31km/h
- Rutland Street (Tomes to Innes) 39km/h

Rutland Street is close but currently within the posted speed limit and may require additional markings in future and/or enforcement. Further checks will be completed again at around 6 months of implementation. At this time, we would use tube counts in addition to geospatial speed data.

3.5.3 Customer Service Request (CSR) Report for the Papanui-Innes-Central Wards

Refer to **Attachment C** for the 1 June – 30 June 2023 statistics, providing an overview of the number of CSRs that have been received, including the types of requests being received and a breakdown of how they are being reported. The Snap Send Solve promotion in the last month may have helped contribute to increased ticket volumes for graffiti in the Central Ward.

<u>Snap Send Solve</u> is the smartphone app the Council offers to help make reporting issues easy, and it is still possible to <u>report issues online</u>, by calling Council on 03 941 8999 or visiting one of the Council's <u>Service centres</u>.

3.5.4 Planned roadworks and closures

Planned roadworks and closures are indicated on the map at <u>this link</u>, which includes those related to contractors as well, while Start Work Notices (SWN) as noted in the following section relate to work being carried out by the Council.

3.5.5 Traffic count data

Vehicle traffic count data collected by the Council for some key locations is displayed at these links for <u>signalised intersections</u> and <u>link roads</u>.

4. Advice Provided to the Community Board

4.1 Start Work Notices (SWN)

SWN relating to the Board area are separately circulated to the Board. All Board area and citywide start work notices can be found at <u>this link</u>. Recent SWN relating to the Board area are:

- Cashel & Worcester Streets tree plantings
- Nursery Road wastewater renewals
- Worcester Street wastewater renewals
- Ellery Street Tree Removals
- Emmett Street Tree Maintenance
- Bordesley Street sub-mains renewal



4.2 Graffiti Snapshot

The Graffiti Snapshot for May 2023 can be found as **Attachment D** to this report. The Council also provides information on graffiti, including tips to prevent it, and about becoming a Graffiti Programme volunteer, at <u>this link</u>.

4.3 **Plan Change 14 – Housing and Business Choice**

Council officer advice circulated 20 June 2023:

We received over 900 submissions and have been summarising these, which will be published on the following webpage with the summary of decisions sought by submitters on 30 June - <u>www.ccc.govt.nz/pc14</u>.

From 30 June 2023 until 17 July 2023, we will be inviting further submissions, enabling those affected by submissions to support or oppose what has been sought in those submissions. For completeness, those who can make further submissions are limited in the Resource Management Act to the following persons – any person representing a relevant aspect of the public interest; and any person that has an interest in the proposed plan change greater than the interest that the general public has. You can find out more information on how to make a further submission on the following webpage from 30 June - <u>https://ccc.govt.nz/the-council/haveyoursay</u>

The Council's submission is now available at <u>www.ccc.govt.nz/pc14</u>, providing you with an opportunity to understand what we are seeking to change and time to consider how it may affect you before we invite further submissions.

The Independent Hearings Panel appointed to hear submitters and make recommendations on submissions will be holding a pre-hearing meeting on Tuesday 1st August. This will be open to all submitters and notice will separately be given of the meeting, proposed hearing schedule and draft hearing procedures for the forthcoming hearings. For more information on the IHP, please refer to their website here - <u>https://chch2023.ihp.govt.nz/</u>

4.4 Update on Greater Christchurch Spatial Plan special consultative process from the Greater Christchurch Partnership

Council officer advice circulated 15 June 2023:

The Council is part of the Whakawhanake Kāinga Komiti (Urban Growth Partnership for Greater Christchurch). The Whakawhanake Kāinga Komiti asked residents through the Huihui Mai engagement in early 2023 how they thought we should tackle important issues such as responding to climate change, preserving the environment, making our region more resilient to natural disasters, and making housing more affordable. You can find out more about this engagement and <u>what we heard here.</u> This engagement and our work to develop the evidence base has informed the development of the draft Greater Christchurch Spatial Plan.

The draft plan opens for public consultation from next Monday 19 June to 23 July 2023, and we are keen for feedback. Links to the Plan and submission form go live on Monday, and will be found at <u>https://greaterchristchurch.org.nz/.</u>

4.5 Memoranda

Memoranda related to matters of relevance to the Board have been separately circulated for the Board's information and are listed below.

- CCC: Launch of 'What Matters Most' early engagement on the Long Term Plan (circulated 6 July 2023)
- CCC: Gloucester Street East West Cycle Connection Removal from Transport Choices Programme (circulated 3 July 2023)



- Orion: Orion Strengthening our Network update works on MacKenzie Avenue and Ensors Road (circulated 30 June 2023)
- CCC: Doris Lusk Reserve Artwork Background and Progress Update (circulated 29 June 2023)
- CCC: Orion Cut and Trim Notices (circulated 27 June 2023)
- CCC: Engagement on 14 tree planting plans (circulated 27 June 2023)
- CCC: Council winter events (circulated 27 June 2023)
- CCC: Bus Stops on Cranford Street response from staff (circulated 23 June 2023)
- CCC: Innes Road street renewal (circulated 22 June 2023)
- Orion: Orion Strengthening our Network update MacKenzie Avenue works (circulated 20 June 2023)
- CCC: Response to Waipapa Papanui-Innes-Central Community Board Enquiries on the Christchurch Northern Corridor Downstream Effects Management Plan (DEMP) (circulated 20 June 2023)
- CCC: Rolleston Avenue & Park Terrace Cycleway (circulated 19 June 2023)
- CCC: PC 14 update for elected members (circulated 19 June 2023)
- CCC: Way Safer Streets transport projects consultation (Transport Choices / CERF Programme) (circulated 16 June 2023)
- CCC: Amendment to start date Greening the East Tree Planting Project (circulated 14 June 2023)

Attachments Ngā Tāpirihanga

No.	Title	Reference	Page
A	Youth Development Fund Grant under Delegation for Amelia Black, Cherry Zhang, Georgia Barrett-Dobson and Jason (Yulin) Zhang	23/962508	
В	Youth Development Fund Grant under Delegation for Olive Williams	23/1034410	
С	Customer Service Requent Report - June 2023	23/1051457	
D	Graffiti Snapshot - May 2023	23/1016250	

Signatories Ngā Kaiwaitohu

Authors	Mark Saunders - Community Board Advisor
	Lyssa Aves - Support Officer
	Trevor Cattermole - Community Development Advisor
	Stacey Holbrough - Community Development Advisor
Approved By	Emma Pavey - Manager Community Governance, Papanui-Innes-Central
	Matthew McLintock - Manager Community Governance Team
	Matthew Pratt - Acting Head of Community Support and Partnerships